- •
- •
- •
- •
- •
- •
- •
- •
- •

Sharing Teaching Images

... primarily of places and objects in the public domain

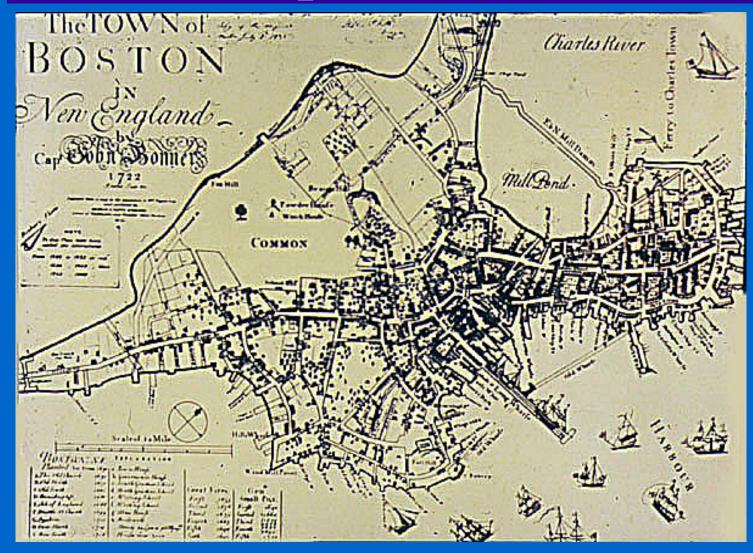




•




The Shape of the Commons




Bonner Map of Boston, 1722

The Shape of the Commons



Bonner Map of Boston, 1722, detail

Preaching to the Choir:




Goal A: Sharing Teaching Images

▲ Our Hybrid Moment

- slides to digital media
- 2 to 5 to 10 years


Preaching II:



▲ Some digital advantages:

- sharable
- no refile
- save / re-purpose sequences
- images sets available to students beyond classroom
- permit ad hoc in lecture
- incorp the 'born-digital'
- ▲ Tilt points
 - Richness (pull)
 - Ease / function (pull)
 - Budg/ admin (push)

Preaching III:



Goal B: Sharing cataloguing ▲ Copy cat' of work ▲ Some local cat' of representation

Desiderata I

- Brings together images and data from multiple institutions and individuals
 - Expand access to teaching images beyond slides owned
 - ▲ Avoid redundant efforts at multiple insts.

 Designed for teaching
 Create Teaching-usedefined (vs. collectionavailability-defined) sets

> • Starting w/ cores, moving outward

 Presented as resources separated from singular interpretive narrative

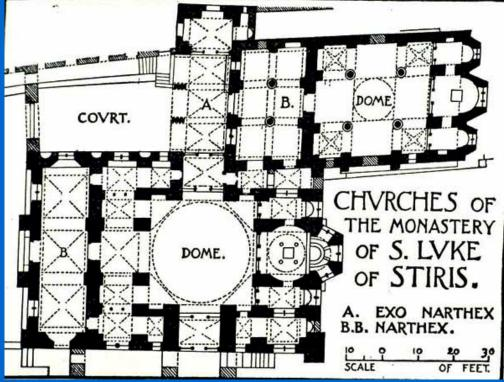
Desiderata II

- Free to educational non-profit users
- Respects rights of image contributors
- Flexibly accessible
 browse as well as search


 Save time / \$\$\$\$, but not without investment in building such a collective resource

Content Focus: Built Environment

- More demanding in terms of representing the place
 - ▲ A. Multiple images
 - ▲ B. Plans always



▲ C. 'Pointed' images




"Pointed" Images

From pedagogue's view vs. postcard view:

- internalized motive for shooting (little voice)



"Pointed" Images II





Archtl /Art Image-Sharing Projects

•Cities/Buildings Archive - Meredith L. Clausen, U. Washington •http://www.washington.edu/ark2/

Art Images for College Teaching - Allan T. Kohl, Minneapolis College of Art & Design
http://arthist.cla.umn.edu/aict/

Digital Archive of European Architecture - Jeffery Howe, Boston College
 <u>http://www.bc.edu/bc_org/avp/cas/fnart/arch/</u>

•Digital Imaging Project: Architecture and Sculpture - M. A. Sullivan, Bluffton College

<u>http://www.bluffton.edu/~sullivanm/index/index.html</u>

•Society of Architectural Historians, Image Exchange Project •<u>http://www.sah.org/imagex.html</u>

building or place	location	date	architect	Kostof	Trachtenberg	Watkin	Gardner	Janson	Stokstad
PREHISTORIC EUROPE									
<u>00003</u> . Oval hut	Terra Amata (Nice), France	c. 400,000 BC		K 2.2	Т 2				
<u>00006</u> . Caves	Lascaux, France	c. 15,000- 13,000 BC		K 2.3, 2.5-10			G 1-3	J 32	S 1-10 to 1-12
00010. Menhirs	Carnac, Brittany, France	c. 4250-3750 BC		K. 2.11, 2.14					S 1-20
<u>00015</u> . Tomb	New Grange, Ireland	c. 3000-2500 BC		K 2.17					S 1-19
<u>00020</u> . House and village	Skara Brae, Orkney Islands, Scotland	c. 3100-2600 BC		K 2.13					S 1-17, 1-18
00190. Stonehenge	MINOAN and MYCENEAN				T 1,9,10, cp1		G 1-21	J 46-48	S 1-0, 1- 21 to 1- 23
0000536 841 - 4 44	00150 Palace of Minos, Knossos, Crete. c. 1700-1400 B.C. (K							TAE	
	 <u>00150a</u>. south pr <u>00150b</u>. plan of 	ropylaea, with bu the domestic qua	ull's horn altar arter, with dra	, photo A. T. anage system					

- <u>00150c</u>, north propylaea, view from southeast, photo A. T
- <u>00150d</u> interior view, room with square piers, photo 1960,

00153. City view, Mycenae, Greece, c. 1600-1200 BC.

- 00153a. distant view, photo 1986, T. Rusnak, Bryn Mawr
- <u>00153c</u>. approach to Lion Gate, photo 1984, J. Nicolais, D
- <u>00153d</u>. view from city walls, photo, H. Eiteljorg II, C.S.A.

00157. Grave circle A, Mycenae, Greece, 16th C. BC. 00250. Hephaestion, Athens. 449-430 B. C.

- 00157a. aerial view, photo 1996, T. Rusnak, Bryn
- <u>00157b</u>, general view side view, photo J. Nicolais,
- <u>00157d</u>, detail of circle interior, photo 1985, G. Vε

00170. Treasury of Atreus, Mycenae, Greece. 13th C

- 00170a. view from east, photo A. T. Kohl, MCAL
- 00170b. section and plan, from H. Gardner Art Th
- <u>00170e</u>. portal, photo 1978. J. Cohen, Bryn Mawr
- <u>00170c</u>. detail of portal, photo A. T. Kohl, MCAD

00180. Lion gate, Mycenae. c.1250 B.C.

- 00180a. lion gate, photo 1961, J. Nicolais, Drexel
- <u>00180c</u>. detail, photo 1960, E. Webb.

- <u>00250a</u>. View from southwest, photo 1961, J. Nicolais, Drexe
- 00250b. Plan.
- <u>00250c</u>. Interior view, photo 1978, J. Cohen, Bryn Mawr Co
- <u>00250d</u>. Approach to east face, photo 1978, J. Cohen, Bryn
- <u>00250e</u>. Oblique view of east front, photo Mary Hart.
- 00250f. Oblique view of south flank with detail of Stylobate, p
- 00250g. Detail of roof between colonades, photo 1993, H. Ei
- 00250h. Interior looking out, photo 1993, H. Eiteljorg Π, C.S.
- 00250i. View from Agora, photo Mary Hart
- <u>00250j</u>. Distant view from Acropolis, photo Mary Hart.
- 00250k. Detail of Metopes (Labor of Theseus), photo Mary I
- <u>002501</u>. Frieze, (Battle between Theseus and sons of Pallas) p

Other Resources:

Perseus Project, Tufts University [link]

Building an image bank on building

Draw from willing

- ▲ Carroll Westfall
- ▲ Alison Stones
- ▲ Fraser Muirhead
- ▲ Jacob Albert
- ▲ Kathleen R. Cohen
- ▲ Other indiv. SAHers & non

Copyrighted images offered by rightsholders

▲ through disciplinary user constituencies.

 More archival websites almost every month, willing

- ▲ Russell Sturgis photos, Wash U
- ▲ E. G. Kilburn photos, U Melbourne

Supplement from public collections, etc.

- ▲ LC, Am Mem
- ▲ Pre-1924 pubs.

Lacunae:

- ▲ 20th c. plans (New dwgs?)
- ▲ Prelim or unexec designs

Related image-sharing projects

Prospects: Disciplinary Initiatives
 Vernacular Architecture Forum

 <u>http://www.brynmawr.edu/itt/vaf/vafic.html</u>

 Bard Graduate Center - Landscape History

Prospects: Broader kinds of sharing
 Collective Visual Resources

 <u>http://www.brynmawr.edu/itt/cvr/cvr.html</u>
 RLG Cultural Materials

Digital 'Schmutz'?

Perhaps, but ... it's up, it's free, it's used, and there are prospects of expansion and incremental improvement by united 'schmutz-meisters.'

And available on the open web, beyond the fences.

Die Neue Schmutzlichkeit

Draws on wide range of resources

of varying quality of image
of """ data
posted with only basic functions

But free, open.
Incremental growth and improvement

Basic Utility

- Core user-defined content for browsing
 - ▲ Survey images, defined by <u>concordance</u> overlaps
 - with AIC, 6 ArtH and ArchH survey texts
 - Sequenced in chronological, cultural sequences, w/ only browser text-string search
- Identified, credited
- Screen res
- Borrow-able, under conditions
- Volunteered and harvested
 - ▲ Gaps addr centrally, in pubs or PD, or ultimately individually

Fuller Function

Generated from db, rather than hard-coded Searchable via multiple variables Cataloguing is sharable Images at various sizes (user's choice) External links integrated Designed interface / tested, tweak loops Choices, data vetted by expert committees

Higher Functions

Expand content beyond core survey sets ▲ Integrate focused, specialized subsets ▲ Allow idiosyncratic, expository front-ends Incorporate moving media, vector graphics Offer multiple interpretive glosses Elegant, intuitive interface meets, exceeds light-table expectation, melts disinclination.

"We"? Who? How?

- Dual loyalties: employer, discipline
 - ▲ In nobody's job descr
 - ▲ Enlighten employers: Collab in our inst's interests
- Find a way: some tasks central, some distributed
- Work with disciplinary societies

Share across the fence with the high-end?

▲ Share w/ other projects for integration, but as a freely offered component, in return for help with building, delivering the content we supply non-exclusively.



